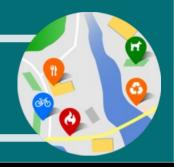
OSM Go!

A simple OSM POI editor



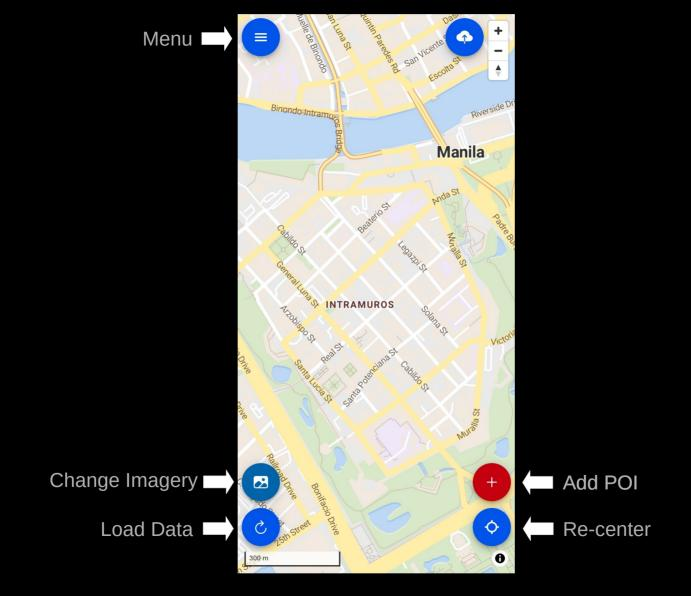
Introduction




Relased by DoFabien on February 2020

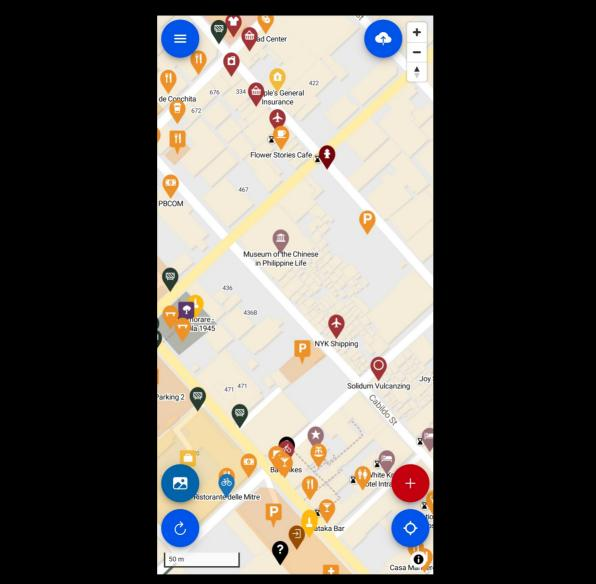
Main website: https://osmgo.com/

Accesible via browsers, as an app in Android, and as a PWA in both Android and iOS.




POI data loaded at a far zoom level.





C Osm Go! 1.7.0

- Log in at OpenStreetMap
- Aerial imagery
- Tag management
- Settings
- About
- m Delete data



Tags management



Manage active tags

This window allows you to hide certain items on the map or add favourites.

Hidden elements are not rendered on the map and are not proposed in the tag list. Use with caution to avoid duplicates.

Manage active tags

Manage hidden tags

This window allows you to make the hidden

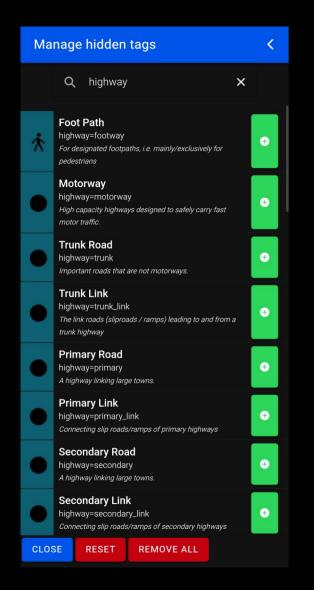
Hidden elements are not rendered on the map and are not proposed in the tag list. Use with caution to avoid duplicates.

Manage hidden tags

Manage your favorites

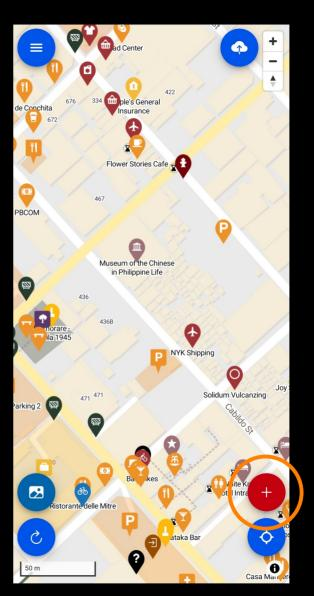
This window allows you to manage your favorite tags.

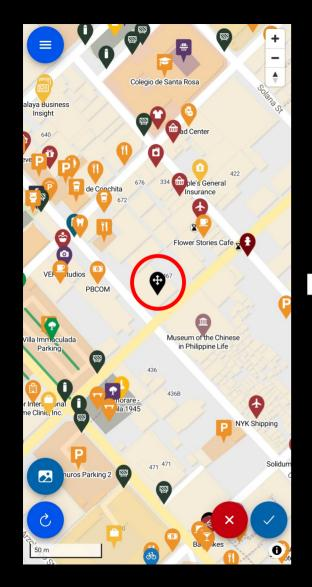
Manage your favorites

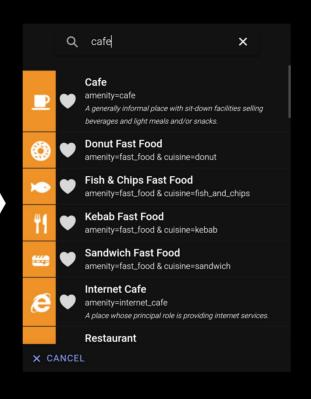


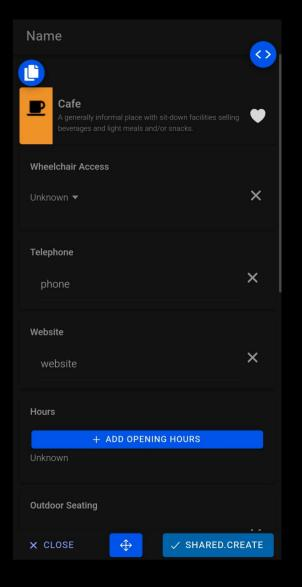


Adding POIs



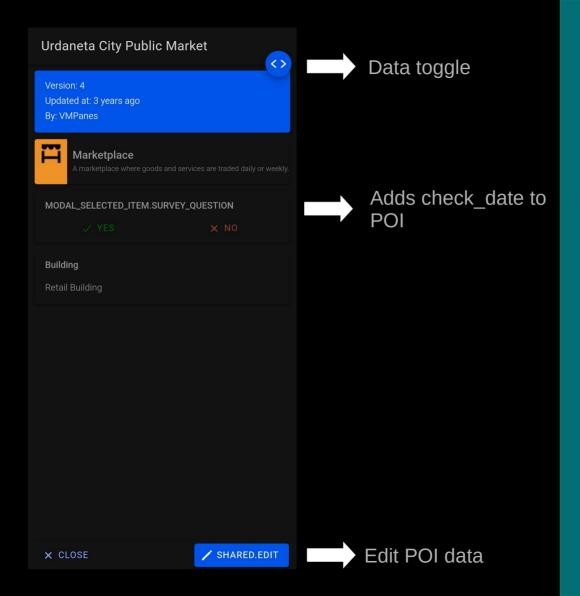


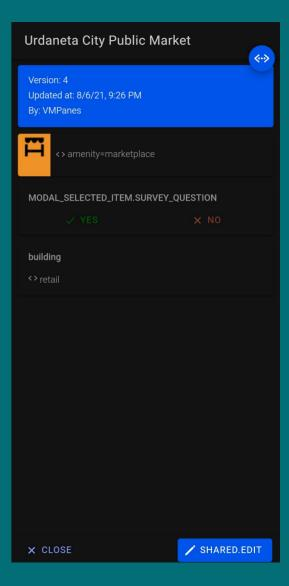


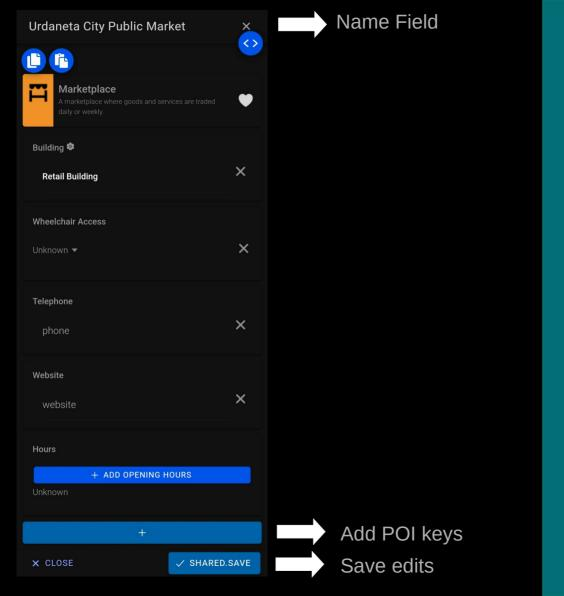


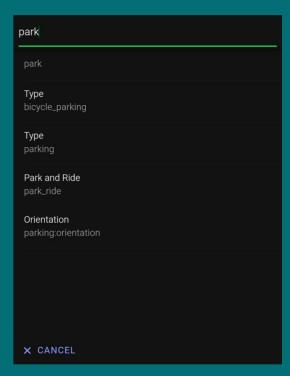
POI Editing





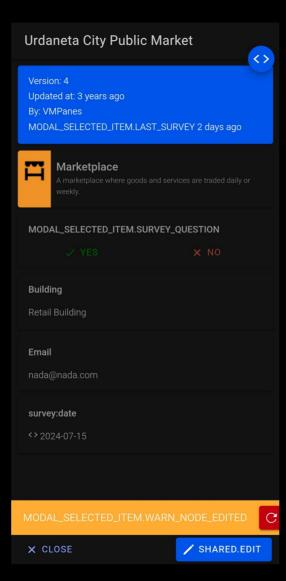






Adding POI keys



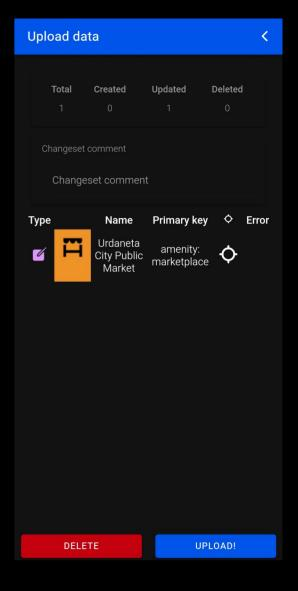




Revert edits

Uploading Changes





Thank you!